ARTMENT OF CONN National Environmental Satellite, Data, and Information Service

CEANIC AND ATMOSPY.

NOAA

INISTRATION

November 4, 2021

CRSRA Updates

30th Meeting of ACCRES

Nathan Boll, Space Policy Analyst **Aerospace Corporation**

Overview

Licensing Update FY 2021 Metrics Expiration of Temporary Conditions License Format Update

Compliance Update FY 2022 Annual Compliance Certification (ACC) Metrics Enforcement Metrics Ground Station Inspections

CRSRA Initiatives Process Improvements Kyl-Bingaman Amendment Cybersecurity Symposium





A DECADE OF GROWTH	2011	2021
Total Licensees	12	67
Total Licenses	26	91
Licensed Satellites On Orbit	5	392
Initial Contact Forms Received	15	74



91 Total Licenses	Total
Tier 1	60
Tier 2	9
Tier 3	22
Licensed Satellites	1182

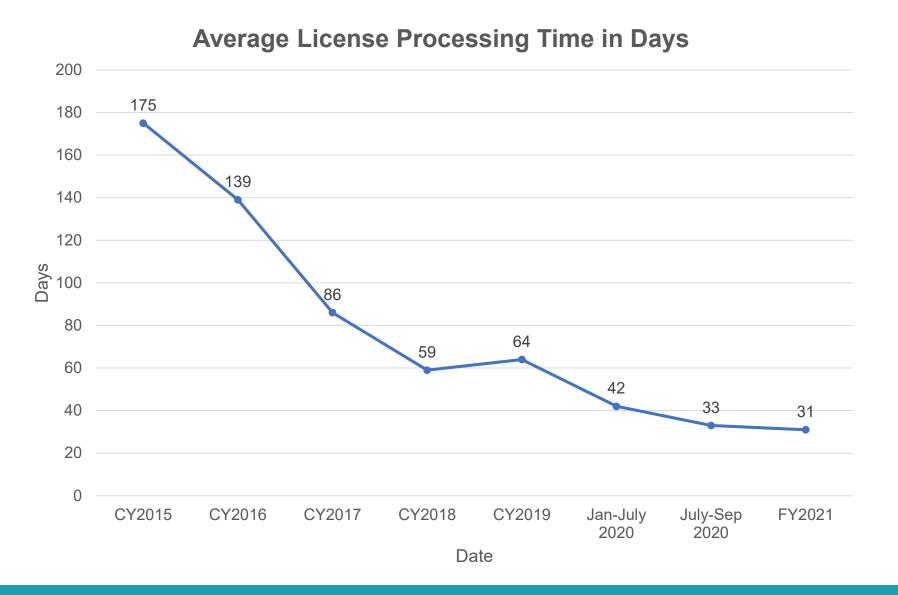


NOAA National Environmental Satellite, Data, and Information Service

Metric	FY21
License Modifications Received	52
License Applications Received	28
New Licenses Issued	24

Since July 20, 2020	Total
Licenses Issued Under the New Regs	35







NOAA National Environmental Satellite, Data, and Information Service

Expiration of Temporary Conditions



- Tier 3 Temporary License
 Conditions expired in June
- USG decided to seek extensions
- Conducted interagency coordination to establish standard procedures



License Format Update

- Conducted Enforceability Review
- Recommendations approved by CRSRA General Counsel
- Licenses will be converted following annual certification





Compliance Update

FY22 Annual Compliance Certification (ACC) Metrics*

92 Open Licenses Required Recertification by October 15th

- 82 have been submitted to date
 - 56 on time / 26 late
 - 40 certified with no modifications
 - 42 certified with modifications required
 - $_{\odot}$ 25 modification requests received
 - o 17 requests have not been submitted
- · 2 licenses were closed
- 8 have not responded
- 1 new license opened





Enforcement Metrics*



- 18 Investigations in FY21
- 7 Investigations in FY22
- More to Come
 - ACC Results
 - License Format Updates
 - Site Inspections



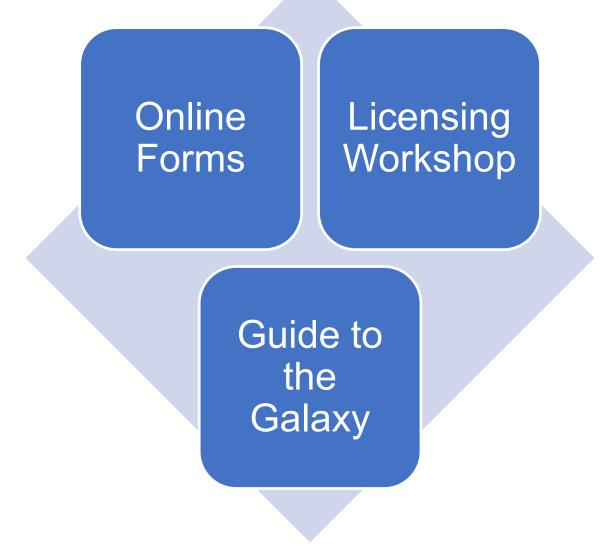
Ground Station Inspections*

- Inspections paused March 2020
 - 300+ sites now require inspection
- Inspections resumed July 2021
 - 22 Inspections in FY21
 - 12 MCCs and 10 Ground Stations
 - 7 investigations
- FY22 Plan
 - Fully resume inspection activities
 - Domestic and overseas locations
 - 75-100 inspections expected





Process Improvements





NOAA National Environmental Satellite, Data, and Information Service

Kyl-Bingaman Amendment

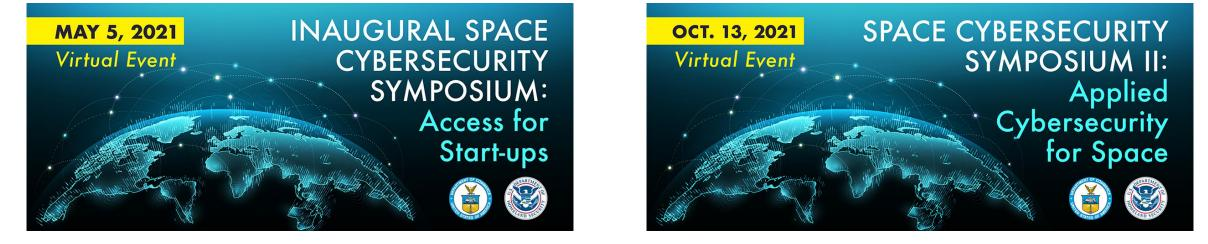
- 2022 Aerospace Study
 - Update of 2020 Report
 - Electro-optical and SAR imagery

- Updated Coordinates of Israel
 - State Department guidance
 - Distribution of data file in 2021





Cybersecurity Symposium



Space Cybersecurity Symposium

Department of Commerce | Department of Homeland Security

Access for Start-ups May 5, 2021

Applied Cybersecurity for Space October 13, 2021



Conclusion

Growing Pains



Facilitate Compliance

Forward Looking Strategy

